



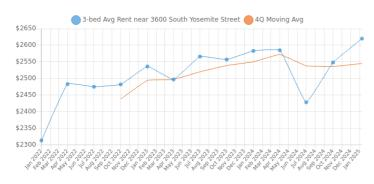
3600 South Yosemite Street Denver, CO

Results based on 19, 3-bedroom, rentals seen within 12 months in a 1.50 mile radius.

AVERAGE MEDIAN 25TH PERCENTILE 75TH PERCENTILE \$2,620 ±4% \$2,600 \$2,329 \$2,911

Report generated: 09 Jan 2025

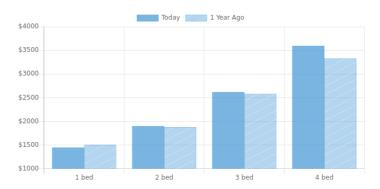
Historical Trend Line



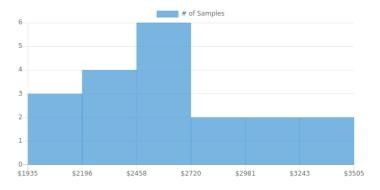
Summary Statistics

Sample Size	19
Sample Min	\$1,935
Sample Max	\$3,500
Sample Median	\$2,600
Sample Mean	\$2,620
Sample Standard Deviation	\$431
25th - 75th Percentile	\$2,329 - 2,911
10th - 90th Percentile	\$2,068 - 3,172
5th - 95th Percentile	\$1,912 - 3,329

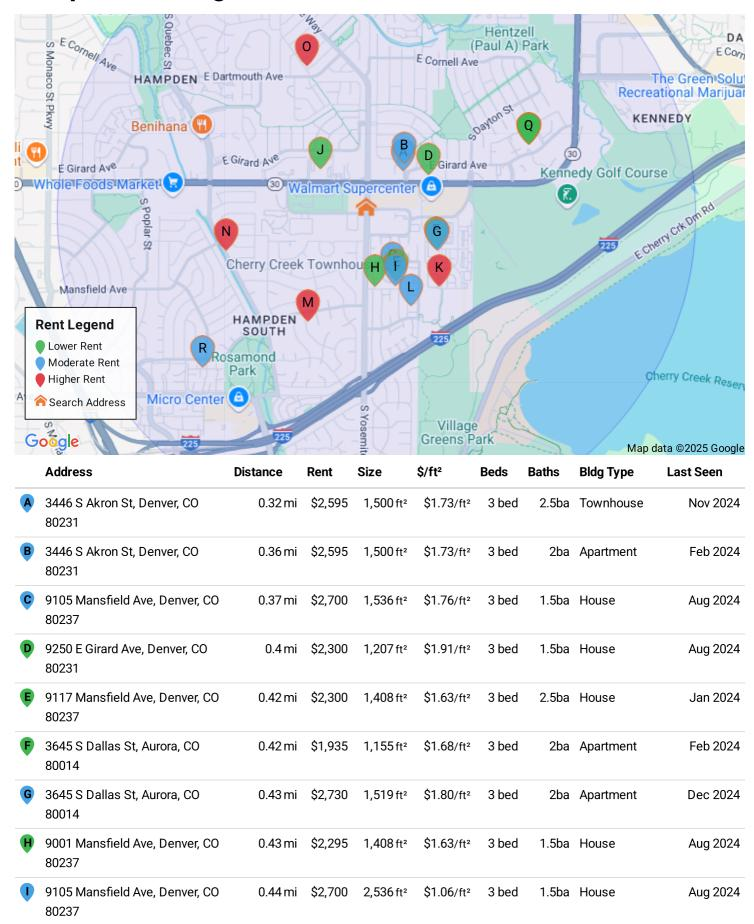
Average Rent by Bedroom Type



Rent Distribution



Sample of Listings Used



	Address	Distance	Rent	Size	\$/ft²	Beds	Baths	Bldg Type	Last Seen
J	8525 E Hampden Ave, Denver, CO 80231	0.44 mi	\$2,050	1,432 ft²	\$1.43/ft²	3 bed	2ba	Townhouse	Dec 2024
K	3899 S Dallas St, Aurora, CO 80014	0.58 mi	\$3,031	1,772 ft²	\$1.71/ft²	3 bed	3.5ba	Apartment	Jan 2024
	3957 S Boston St, Denver, CO 80237	0.59 mi	\$2,600	1,584 ft²	\$1.64/ft²	3 bed	3ba	House	Dec 2024
M	3924 S Whiting Way, Denver, CO 80237	0.77 mi	\$3,500	2,354 ft²	\$1.49/ft²	3 bed	2.5ba	House	Jul 2024
N	3770 S Tamarac Dr, Denver, CO 80237	0.94 mi	\$2,999	2,528 ft²	\$1.19/ft²	3 bed	2ba	House	Jul 2024
	8731 E Cornell Dr, Denver, CO 80231	1.01 mi	\$3,495	2,588 ft²	\$1.35/ft²	3 bed	3ba	House	Jul 2024
P	10025 E Girard Ave, Denver, CO 80231	1.02 mi	\$2,307	1,072 ft²	\$2.15/ft²	3 bed	1.5ba	Townhouse	Nov 2024
Q	10025 E Girard Ave, Denver, CO 80231	1.02 mi	\$2,149	1,085 ft²	\$1.98/ft²	3 bed	2ba	Apartment	Dec 2024
R	7755 E Quincy Ave T31, Denver, CO 80237	1.41 mi	\$2,800	2,100 ft²	\$1.33/ft²	3 bed	3ba	Condo	Jan 2024
S	8731 E Amherst Dr, Denver, CO 80231	1.42 mi	\$2,695	1,364 ft²	\$1.98/ft²	3 bed	2.5ba	House	Apr 2024

Public Record Data

Vitals

This information is compiled from various public sources and has not been verified by Rentometer. We do not have the ability to change this information.

Property Size

Bedrooms	0	Building Area	144,096 ft²
Baths	0	Lot Area	2.9720 acres
Year Built	1974	Lot Dimensions	0.0×0.0
Property Use Group	Multi-Unit Professional		
Tax Information		Deed Information	
Year Assessed	2023	Mortgage Amount	\$
Assessed Value	\$4,384,450	Mortgage Date	
Tax Fiscal Year	2023	Lender Name	
Tax Rate Area	DENV		
Tax Billed Amount	\$339,733.53		
Sale Information		Other Information	
Assessor Last Sale Date	2019-10-14	Roof Material	Unknown
Assessor Last Sale Amount	\$13,350,000	HVAC Cooling Detail	Unknown
Deed Last Sale Date	2019-10-14	HVAC Heating Detail	Heat Pump
Deed Last Sale Amount	\$13,350,000	HVAC Heating Fuel	Unknown

The research and data included in this report is aggregated from a variety of sources and many are third parties that are not affiliated with Rentometer, Inc. The information is believed to be accurate, but Rentometer, Inc. does not provide a warranty of any kind, either expressed or implied.

Copyright ©2025 Rentometer, Inc.